


# For Sale 5.3 Acres | \$396,226 / AC Commercial Land



### 1193 & 1195 Centre Turnpike

1193 & 1195 Centre Turnpike Orwigsburg, Pennsylvania 17961

### **Property Highlights**

- · Great development opportunity
- 5.3 acres on two parcels
- · Left and Right turn access onto Route 61
- 13,000 Vehicles per day via Penn Dot

#### Property Overview

5.3 Acres of land strategically placed along Route 61 North in Orwigsburg, PA. These parcels are located next to St. Luke's / Geisinger Health System medical campus, featuring a 88 bed hospital, 20,000 SF Cardiac Specialty MOB, and a 20,000 SF General Practice MOB. Additionally, a New Rutter's Convenience Store with expanded truck parking is under construction across the street

### Offering Summary

<b>Sale Price:</b> \$2,100,000					
Lot Size: 5.3 Acr					
Demographics	1 Mile	5 Miles	10 Miles		
Total Households	379	5,902	32,701		
Total Population	945	14,896	80,099		
Average HH Income	\$69,183	\$68,724	\$55,585		

#### For More Information

#### Brian McCahon

O: 610 370 8510 bmccahon@naikeystone.com

#### John Buccinno, SIOR CCIM

O: 610 370 8508 jbuccinno@naikeystone.com

We obtained the information above from sources we believe to be reliable. However, we have not verified its accuracy and make no guarantee, warranty or representation about it. It is submitted subject to the possibility of errors, omissions, change of price, rental or other conditions, prior sale, lease or financing, or withdrawal without notice. We include projections, opinions, assumptions or estimates for example only, and they may not represent current or future performance of the property. You and your tax and legal advisors should conduct your own investigation of the property and transaction.



# For Sale 5.3 Acres | \$396,226 / AC Commercial Land

\$2,100,000 Sale Price

#### Location Information

Location information	
Building Name	1193 & 1195 Centre Turnpike
Street Address	1193 & 1195 Centre Turnpike
City, State, Zip	Orwigsburg, PA 17961
County	Schuylkill
Building Information	
Best Use	Retail
Free Standing	No

### **Property Information**

Property Type	Land
Zoning	C-1, Commercial
Property Subtype	Retail
APN#	35-05-0098.002 & 35-05- 0097.000
Township:	West Brunswick Township
School District:	Blue Mountain
Utilities & Amenities	
Oneita water pr	resent with public water under

Water	Onsite water present, with public water under 100' to the north -Low volume HOP permit in place
Sewer	Public sewer hook up at street





# For Sale

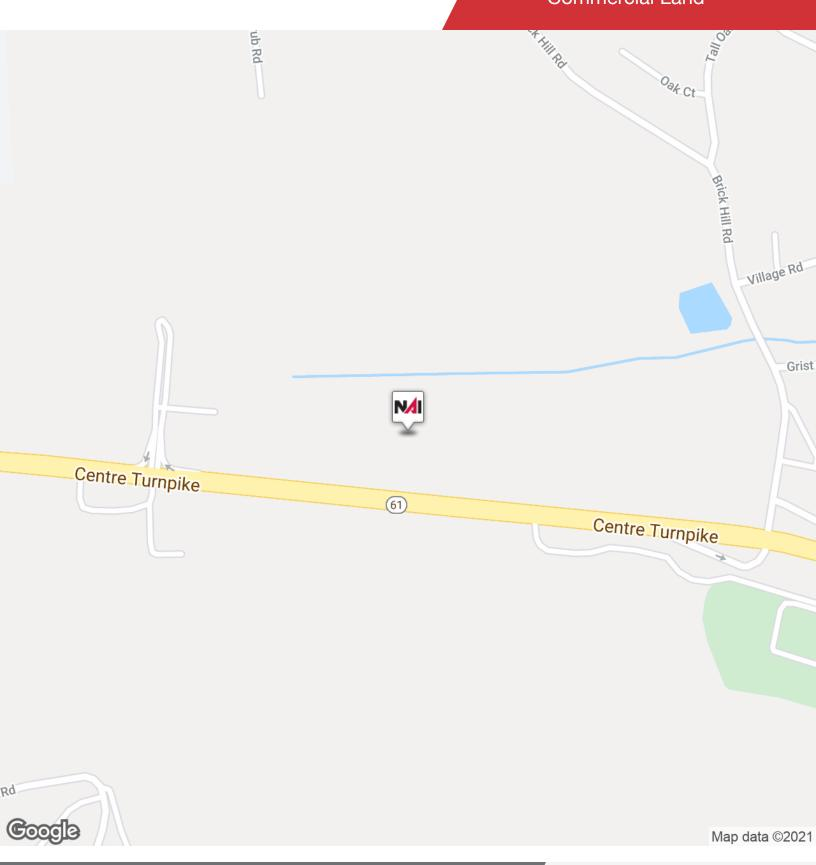
5.3 Acres | \$396,226 / AC Commercial Land





# For Sale

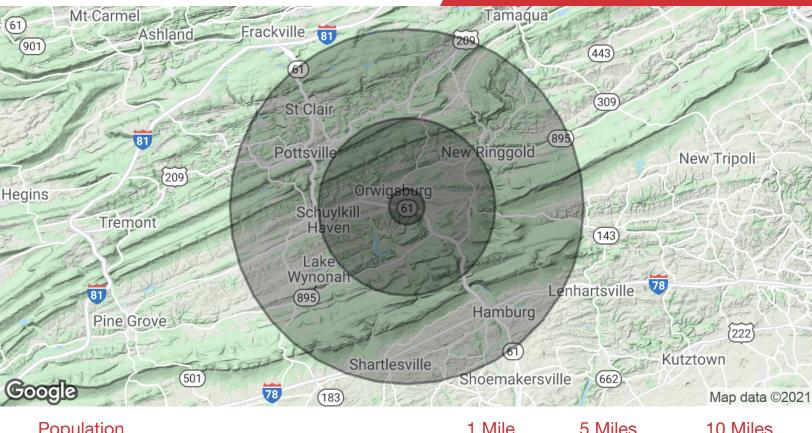
5.3 Acres | \$396,226 / AC Commercial Land





# For Sale

5.3 Acres | \$396,226 / AC Commercial Land



Population Total Population	<b>1 Mile</b> 945	<b>5 Miles</b> 14,896	<b>10 Miles</b> 80,099
Average age	45.1	43.1	41.3
Average age (Male)	43.3	41.7	40.1
Average age (Female)	46.3	44.2	42.7
Households & Income	1 Mile	5 Miles	10 Miles
Total households	379	5,902	32,701
# of persons per HH	2.5	2.5	2.4
Average HH income	\$69,183	\$68,724	\$55,585

<sup>\*</sup> Demographic data derived from 2010 US Census